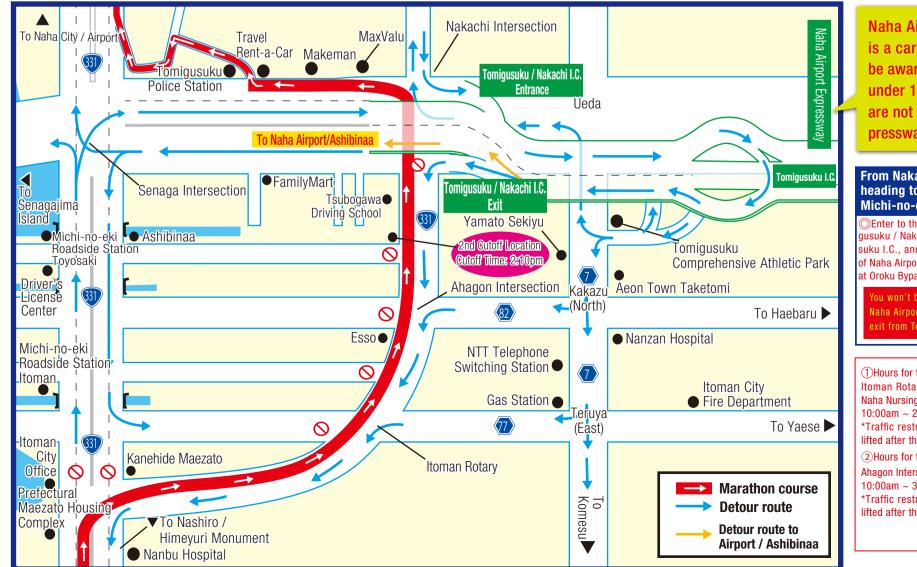


Detour routes for Toyosaki / Nishizaki



Naha Airport Expressway is a car-only road. Please be aware that motorcycles under 125cc and scooters are not allowed on the expressway.

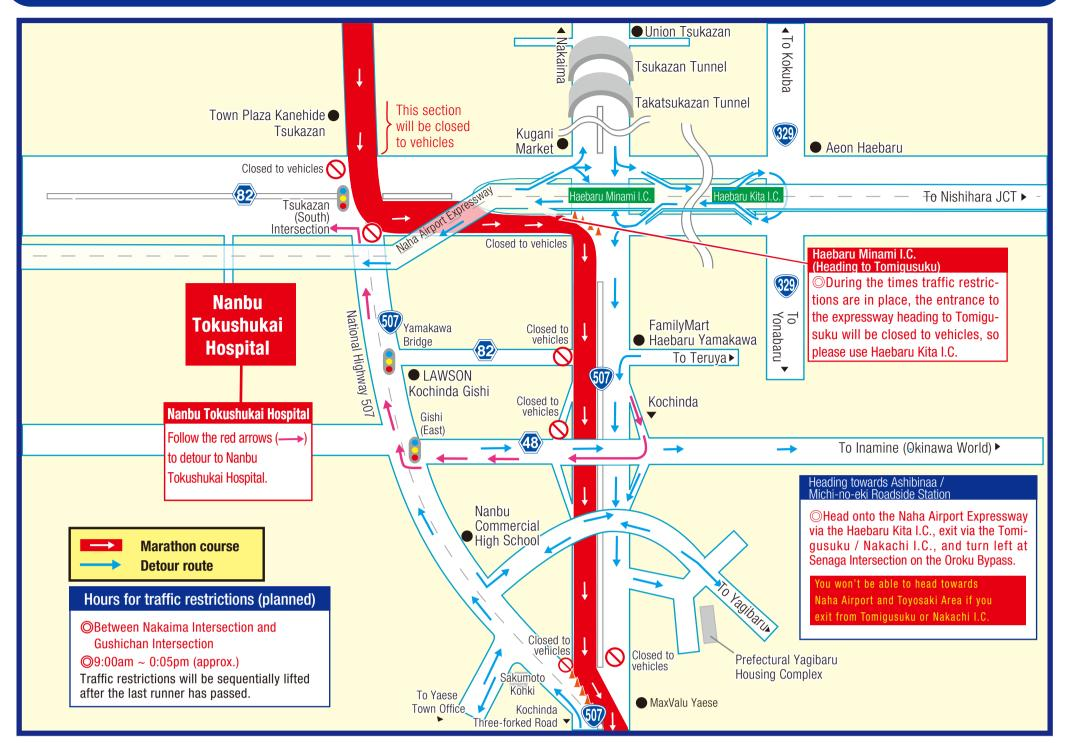
From Nakachi Intersection, heading towards Ashibinaa / Michi-no-eki Roadside Station

Enter to the Expressway via the Tomigusuku / Nakachi I.C., detour to Tomigusuku I.C., and exit from final destination of Naha Airport Expressway, then turn left at Oroku Bypass Intersection.

You won't be able to head towards Naha Airport and Toyosaki Area if you exit from Tomigusuku or Nakachi I.C.

①Hours for traffic restrictions (planned) Itoman Rotary ~ Naha City Med Assoc. Naha Nursing School 10:00am ~ 2:10pm (approx.) *Traffic restrictions will be sequentially lifted after the last runner has passed. ②Hours for traffic restrictions (planned) Ahagon Intersection ~ Oroku Bypass 10:00am ~ 3:15pm (approx.) *Traffic restrictions will be sequentially lifted after the last runner has passed.

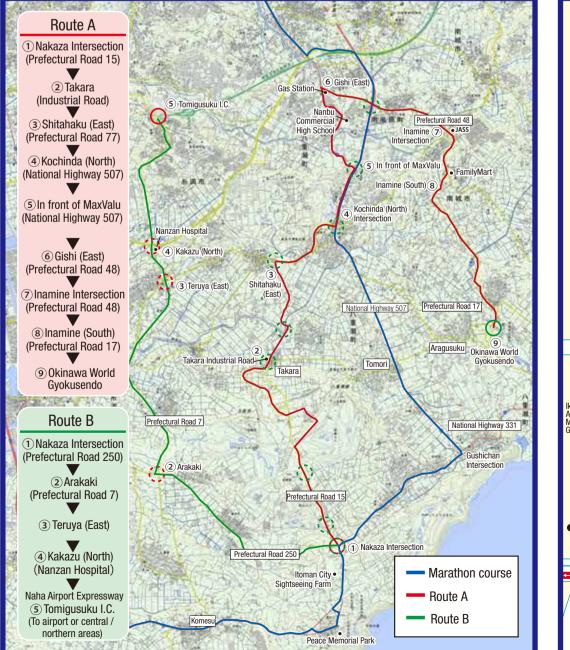
Detour routes for Nanbu Tokushukai Hospital, Tomigusuku, and Nakachi I.C. area



 $\overline{7}$

Detour routes from Nakaza Intersection





Ist Cutoff Location: In frot of the Peace Memorial Park Itoman City Sightseeing Farm (Uchinaa Farm) Temporary parking area (300 vehicles) December 1 (Sun) 8:00am ~ 1:30pm *Intry to the first cutoff location (within Peace Memorial Park) will not be possible during the traffic restriction times and immediately after their lifting. Please use the temporary parking area at Itoman City Sightseeing Farm if you are a marathon supporter or visiting to use or support the Peace Memorial Park facilities. *Please note that entry only from the direction of Himeyuri Monument will be possible during traffic restriction times. Mours for traffic restrictions (planned) ©Peace Memorial Park ©9:30am ~ 0:15pm (approx.). Traffic restrictions will be sequentially lifted after the last runner has passed.

